Greetings from our Sacred He Sapa Black Hills

Carla Rae Marshall



Contact info: tipistola@gmail.com Facebook & Twitter Mnicoujou-Oglala Lakota/CRST Grandmother Earth Advocate/Water Protector Founder of Wateca Challenge (Respect, Reuse, Repurpose, Recycle)

Board Member:

- Black Hills Clean Water Alliance bhcleanwateralliance.org
- Rapid Creek Watershed Action Rapidcreekwatershed.org

Presenting

Keep Black Hills Water Alive!

Protecting Water & Land from destructive and toxic mining.

Final Presentation for the National Equity Atlas Fellowship - June 2023

Since time immemorial, HESAPA (Black Hills) has been known to us as Wamaka Ognaka Icante. - *The Heart of Everything That Is.*

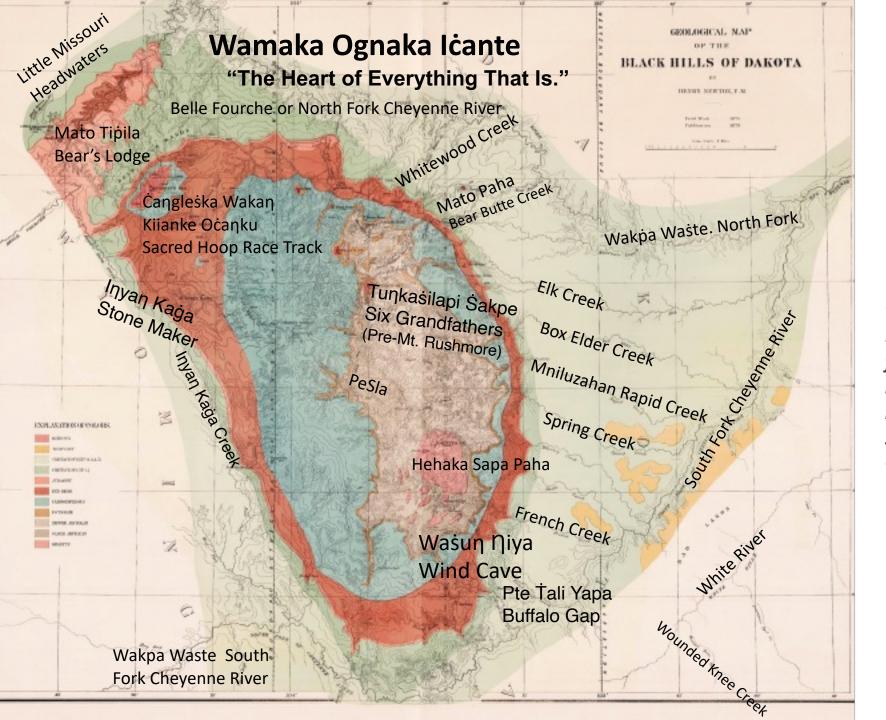
This ancient "oasis" on the prairie, our sacred site, provides us with our natural medicines, food, and healing waters, and is home to 1,000s of species of wildlife and plant nations. Today, we must work fast to protect our HEART!



"HeSapa holds our creation story - our coming into being as human beings. They hold our ancient teachings, stories, and historical events. They hold eons of memory in our DNA and Water is our main entity. We must protect water at all costs"

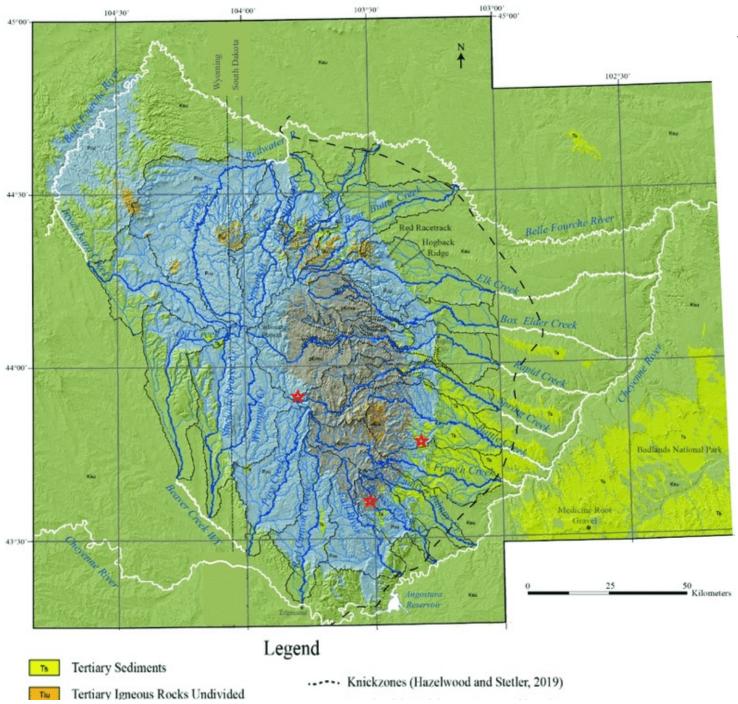
> - Carla Rae Marshall, Mnicouju/Oglala Lakota Photo is Mitakosa – Lila – she's my Lila Rae of Sunshine.





Major bedrock aquifers Spearfish, Minnelusa, Minnekahta, the Madison, Deadwood, and Inyan Kara.

"The Madison and Minnelusa are the two most important aquifers in the Black Hills area because of utilization for water supplies and important influences on surface-water resources resulting from large springs and stream-flow-loss zones." – United States Geological Survey: Geochemistry of the Madison and Minnelusa Aquifers in the Black Hills Area, South Dakota.



Waterways of the HeSapa Connections to Sacred and Special Spaces

The Black Hills, in western South Dakota and northeastern Wyoming 1.2 million acres of forested hills approximately 110 miles long and 70 miles wide. There are **11** reservoirs, 30 campgrounds, 26 picnic areas, 2 scenic byways, **1,300 miles of streams**, 13,000 acres of wilderness, 353 miles of trails, 2 ski resorts, and much more."

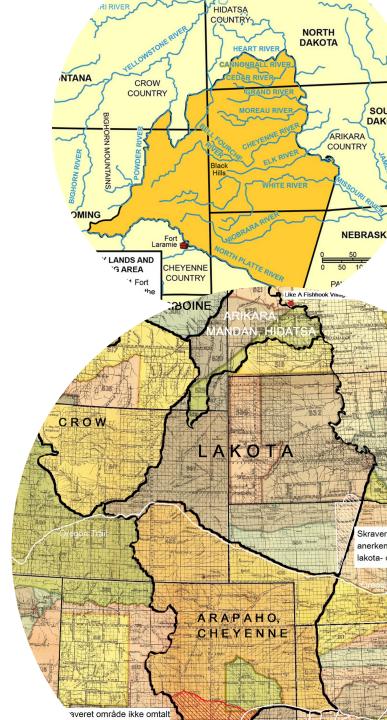


BLACK HILLS WATERSHEDS

- 1. CROW CREEK
- 2. WHITEWOOD CREEK
- 3. BEAR BUTTE CREEK
- 4. SPEARFISH CREEK
- 5. ELK CREEK
- 6. BOX ELDERS CREEK
- 7. RAPID CREEK/CASTLE CREEK (UPPER/LOWER)
- 8. SPRING CREEK
- 9. BATTLE CREEK

HeSapa is Treaty Territory

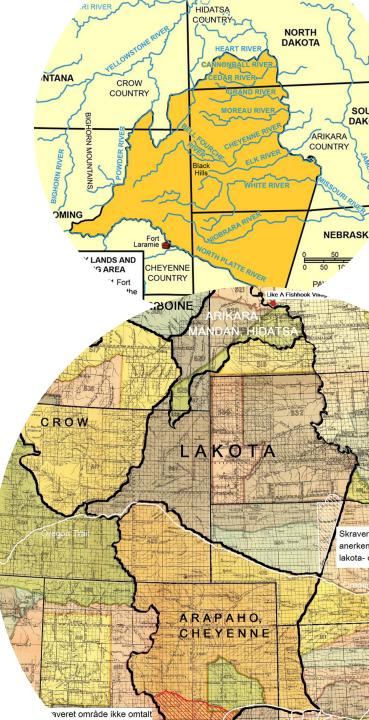
- Treaties were signed with the U.S. Government in 1825, 1851 & 1868 - resulting in Lies and Broken Promises.
- Treaties are the "Supreme Law of the Land"
- 1872 General Mining Act was passed and is still in use today.
- Gold was discovered in French Creek in 1872 -Whites and Miners encroached illegally into the Black Hills. Our Lakota ancestors ask the U.S. to protect their lands from illegal occupation. They received no help.

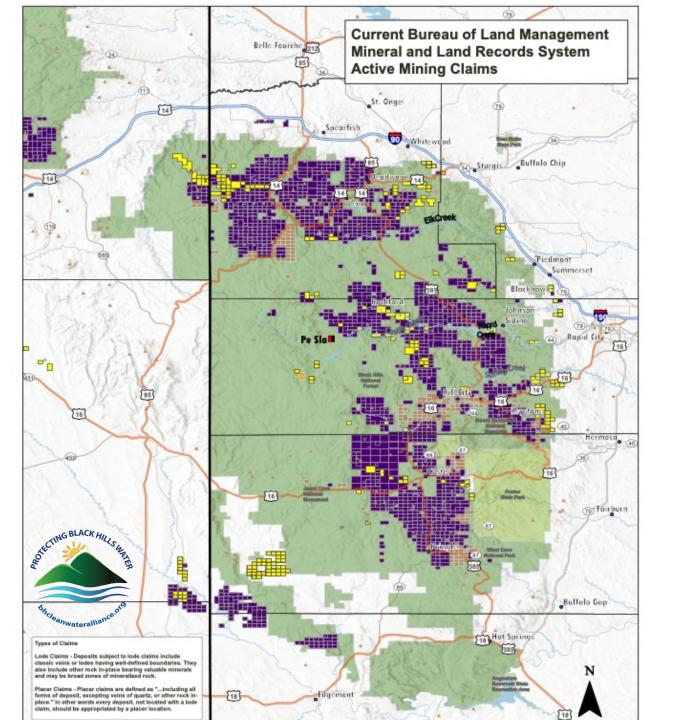


HeSapa is Treaty Territory

- 1875 Federal government tried to buy the Black Hills for \$5 million. Our ancestors refused to meet with the government commission. THE BLACK HILLS ARE NOT FOR SALE!
- Thus, the U.S. and white militia began their systemic genocide of Indigenous Nations to overtake our homelands for Mining and Homesteading to U.S. citizens and immigrants.
- Genocide tactics included; starvation, massacres, imprisonment, forced relocation to reservations, rape of women, murders, and stealing of children for the assimilation process and policies of "Kill the Indian, Save the Man" in Government and Church ran Boarding Schools.
- Indigenous People were not considered U.S. citizens until 1924 (Indian Citizenship Act of 1924)

WE REMEMBER – HISTORICAL TRAUMAS RUN DEEP IN OUR DNA, TOO!





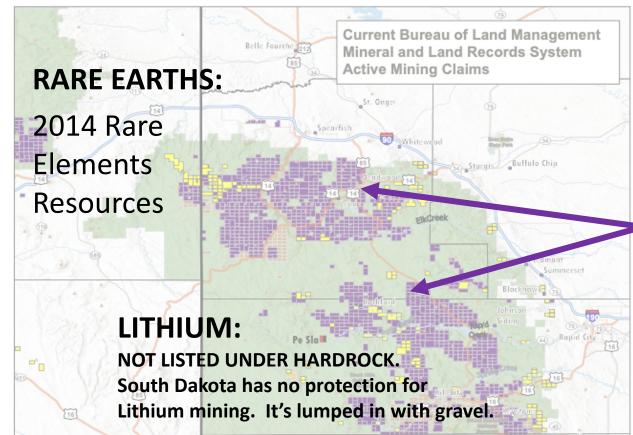
We are under Attack!

As of April 26, 2023 - There are 248,000 acres of active mining claims in the Black Hills

This means that these active mining claims could become large-scale mines.

Currently, there is only one large-scale gold/silver mine operating in South Dakota called the Wharf.

More information and maps at bhcleanwateralliance.org



About 10 projects are seeking to explore for Lithium.

URANIUM:

2009 Powertech Proposed mine

Now owned by enCore Energy

MINING COMPANIES ARE SEEKING GOLD AND MORE.

GOLD & SILVER:

Wharf Resources/Coeur Mining

• Operating large-scale mine and expanding.

GOLD Exploration and/or Proposed Projects:

- 2017 Mineral Mountain Resources
- 2018 Agnico Eagle
- 2019 F3 Gold

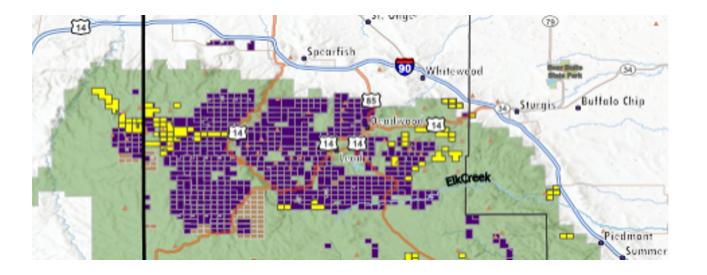
Fairburn

- 2021 Dakota Gold
- 2021 Solitario Resources (Previously Solitario Zinc)

Types of Claims

classic verins or lodes having well-defined in January ado include of ther rock in-place bearing value black desi and may be broad zones of mineralized rock. Placer Claims - Placer claims are defined as "...Including al orms of deposit, excepting verins of quartz, or other rock is

HISTORIC GOLD MINING SCARRED THE LAND AND LEFT A TOXIC LEGACY!



Gold Uses:

- 1. Jewelry 51%
- 2. Bullion 26%
- 3. Central Banks 12%
- 4. Industry 11% -

Gold is not a critical mineral

Since 1872 gold mining in the Black Hills has gone through the boom-and-bust phases.

- 1877 2001 the Homestake Mining Company, was the second-largest gold mine in the U.S.
- extracted over 42 million ounces of gold,
- used billions of gallons of water and left scarred lands
- wantonly discharged toxic mine tailings into Whitewood Creek and Gold Run Creek for over 100 years.

The Gilt Edge Mine, a 360-acre mine was abandoned. It has been Superfund Site since 2000 due to Acid Rock Drainage

Historic Homestake Mine open cut where gold was mined from 1876-2001.

1200 feet deep and ½ a mile wide.





Gilt Edge is an abandon gold mine turned into a Federal Superfund Site. – ACID ROCK DRAINAGE (ARD) ENVIRONMENTAL DAMAGES DOWNSTREAM – A Toxic Legacy – Who is Responsible for Reclamation?

• Whitewood Creek, a tributary of the Cheyenne River, provides water to rural and tribal communities in Western South Dakota.

• Homestake used creeks as tailings and municipal waste dumps for nearly 100 years.

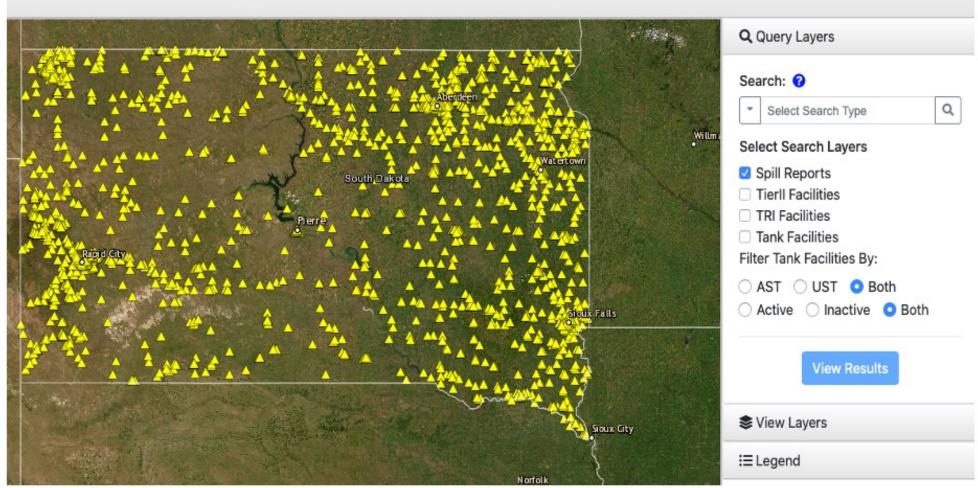
• Heavy Metals, such as lead and mercury, traveled 200 miles downstream reaching the Oahe Reservoir in North Central South Dakota.

• In 1981 Whitewood Creek became a Superfund Site and was delisted in 1996.

Rapid Creek, approx. 89 miles long, is a tributary of the Cheyenne River ENVIRONMENTAL DAMAGES DOWNSTREAM – A Toxic Legacy – Who is Responsible?

- 1999 A Consent Decree of the 1997 Natural Resource Damage Assessment lawsuit was negotiated, in which Homestake agreed to:
- Pay a \$4 million settlement into the Homestake Mining Company Natural Resource Restoration Fund.
- Pay the United States \$500,000 to reimburse natural resource damage assessment costs incurred.
- Pay the Cheyenne River Sioux Tribe \$500,000 for future environmental monitoring or other environmental purposes. Homestake also agreed to transfer by gift deed, 400 acres of land from its holdings within the Black Hills area to the tribe for non-commercial purposes.
- Develop a land exchange for BLM lands alleged to be contaminated by tailings.

South Dakota Department of Agriculture and Natural Resources provides citizens with an interactive map of all the toxic spills and environmental events that are hazardous to humans and the environment.



South Dakota Department of Agriculture and Natural Resources Tanks, Spills, and Environmental Events Map

URL is https://apps.sd.gov/NR42InteractiveMap

The Wharf Mine is the only operating Large-Scale Mining in South Dakota. Toxic Cyanide Spells happen there and those must be reported to the State. URL is https://apps.sd.gov/NR42InteractiveMap

The Wharf Mine is an open pit, heap leach - gold and silver mine with a carbon-in-column recovery system processing facility.
 Wharf owns the land and is regulated by the State for water quality and land usage.

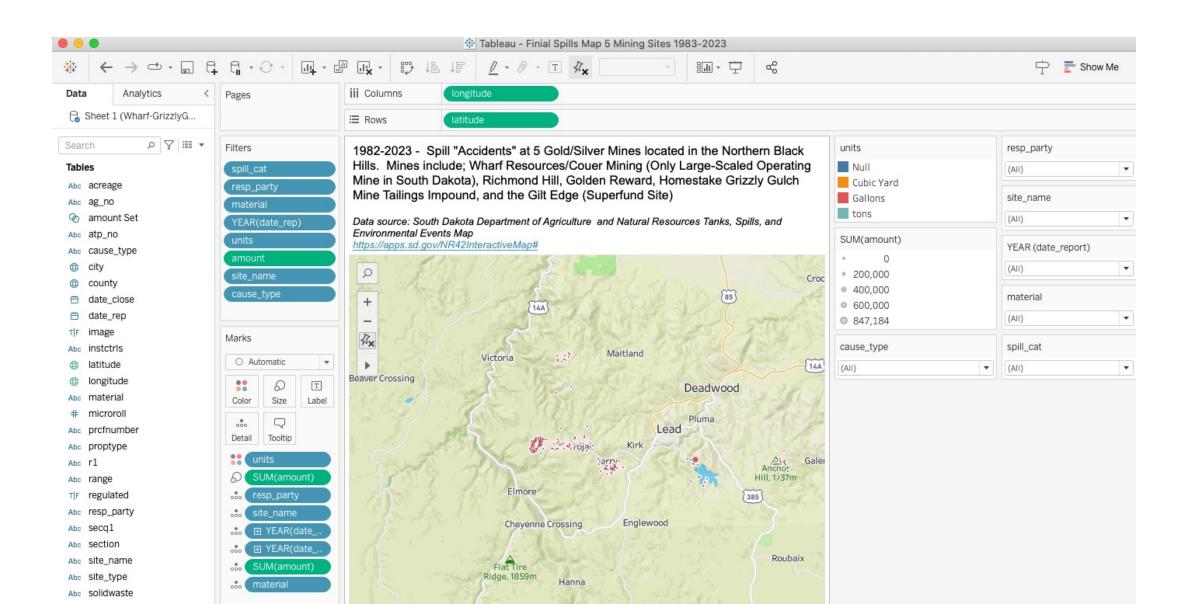
> The estimated circumference around this Mega Mine is 7.5 miles



Data was downloaded from the state database to create an interactive map in Tableau to highlight five locations where heavy mining occurred.

URL is https://apps.sd.gov/NR42InteractiveMap

This NEW interactive map will provide the user with more information upon click. The Tableau map will also allow a user to sort through more fields for easy access to finding information.



units 1982-2023 - Spill "Accidents" at 5 Gold/Silver Mines located in the Northern Black Hills. Mines include; Null Wharf Resources/Couer Mining (Only Large-Scaled Operating Mine in South Dakota), Richmond Hill, Cubic Yard Golden Reward, Homestake Grizzly Gulch Mine Tailings Impound, and the Gilt Edge (Superfund Site) Gallons Data source: South Dakota Department of Agriculture and Natural Resources Tanks, Spills, and Environmental Events Map tons https://apps.sd.gov/NR42InteractiveMap# amount 0 Q 200,000 Maitland • 400,000 Mount Theodore 14A +600,000 Roosevelt, 1734m 14A 0 847,184 _ 4× Deadwood spill_cat (AII) Ŧ Central City ► material Pluma (AII) * Lead resp_party Kirk Troian (AII) • 0 A Galena Terry 14A site_name 44.33602 latitude: Terry Peak (AII) • -103.7431 longitude: 2147m Elmore material: **Cyanide Solution** YEAR (date_report) units: Gallons (All) * Homestake Mining - Solution Release site name: Homestake Mining Company resp_party: cause_type Englewood Cheyenne Crossing Year of date_rep: 2006 Woodville (AII) Ŧ Year of date_close: 2007 85 633,000 amount: Roubaix Flat Tire

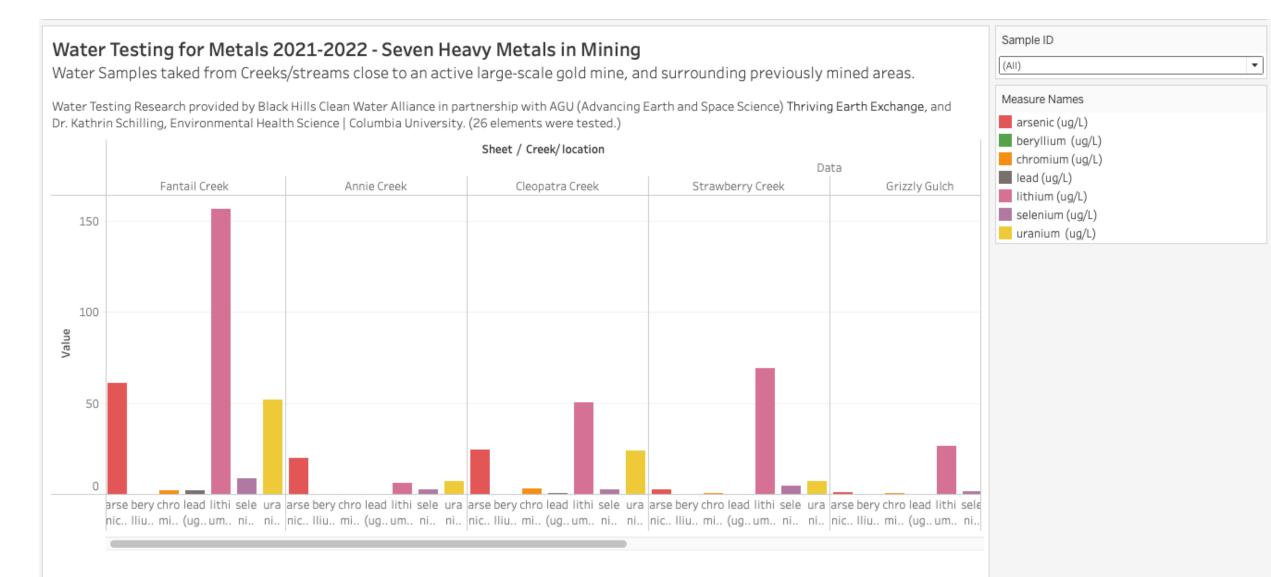
dge, 1859m



Since 1983 Wharf reported 184 "Accidental" Spills to the State.

Total Units (gallons, tons, cubic yards?) add up to 124,216; cyanide solutions, petroleum, diesel, and mining pond releases/spills, etc.

The Black Hills Clean Water Alliance partnered with AGU/Thriving Earth Exchange and had water testing done below the Wharf mine in these creeks. From this data, provided by Dr. Kathryn Schilling, I created this bar chart in Tableau showing the top seven heavy metals in mining.



Using information from the research

- In March 2023 Wharf applied to the state for another expansion of 40+ acres.
- A public comment period was held and those who commented could intervene.
- I am a sole-intervener and used my research as a basis to object to their expansion.
- And, since I did intervene this permitting process is now a contested case and it received media attention.
- Wharf is currently in violation of state surface water selenium standards are the East Branch of False Bottom Creek and at a higher level then EPA standards
- The South Dakota DANR Board of Minerals and Mining will decide on this expansion in July.



Wharf Surface Water Quality Issue

- Wharf currently in violation of state surface water selenium standards in the East Branch of False Bottom Creek
- Increasing selenium trends in False Bottom Creek since 2014
- In June 2021 department noted concentrations were at a level that would require selenium to be analyzed for selenium (IV) and selenium (VI).
- * Selenium (VI) confirmed to be the primary selenium species present in creek
- Acute limit for selenium (VI) is 12.8 ug/L
- Concentrations in samples exceeded acute limit several months since start of speciation

PRETTY

UGLY

Pactola Reservoir Black Hills - 2023

Wharf Gold Mine Black Hills - 2023

Lila Wopila (A Huge Heartfelt Thank You) to Policy Link and the National Equity Atlas Fellowship, our Cohert leader and all the fellows. This has been a gifting learning about data collection and use, and the tech tools to help us Protect our Sacred HeSapa. Thank You. Carla Rae Marshall