
Rompecadenas Chainbreaker



Cathy Garcia Communications Organizer

Rompecadenas es una organización de justicia económica y medioambiental basada en sus miembros. Trabajamos para ampliar el acceso al transporte asequible y a las comunidades sostenibles para los trabajadores de la región de Santa Fe, NM.

Chainbreaker is a member-based economic and environmental justice organization. We work to expand access to affordable transportation and sustainable communities for workers in the Santa Fe, NM region.

Displacement is a Civil Rights Issue

Gentrification, Displacement, and **Dispossession** are the historical, current and future harms.

Historically and currently, gentrification <u>disproportionately</u> affects communities of color.

Gentrification occurs in areas of historic disinvestment. This leads to an <u>increase</u> in housing costs – for rent or sale.

Nationally, about <u>40% of Black and</u> <u>Latino households</u> experience housing insecurity, compared with 25% of the general population.

Influx of residents with more income, resources, access, and political power. → Displacement of renters, low-income residents and people of color.

Santa Fe has a <u>long and continuous history</u> of displacement of Latino residents through several waves of gentrification.



Half of renters in Santa Fe are **rent burdened**, or pay more than 30% of their income on rent.

Nearly a quarter are severely rent burdened, or pay more than 50% of their income on rent.

THIS IS **NEW MEXICO**

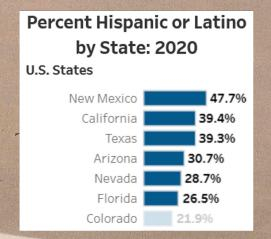
Area:

121,591 sq mi (314,915 km²)

5th largest state, by area



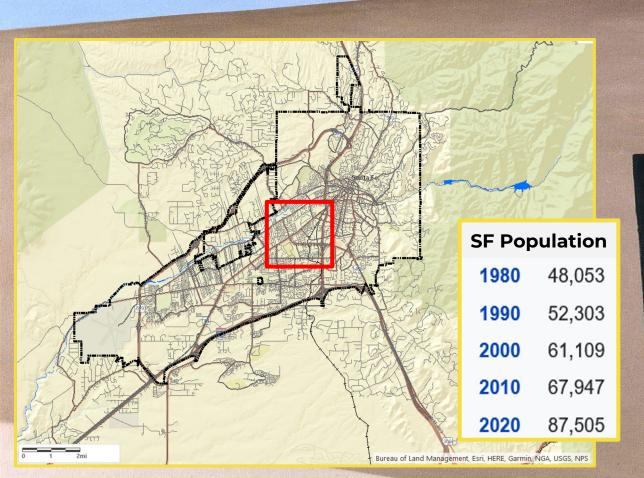
36th largest state, by pop.46th largest, by density



NM Population		SF Population	
1980	1,302,894	1980	48,053
1990	1,515,069	1990	52,303
2000	1,819,046	2000	61,109
2010	2,059,179	2010	67,947
2020	2,117,522	2020	87,505



THIS IS SANTA FE



Time Immemorial -Oghá P'o'oge 1610 - Spanish establish Santa Fe

1912 - Statehood

Area 52.34 sq mi (135.57 km²)

Area Median Income

	1 Person	2 Person
30%AMI	15,350	17,550
50%AMI	25,550	29,200
65%AMI	33,250	38,000
80%AMI	40,900	46,750
100%AMI	51,150	58,450
120%AMI	61,400	70,150



Residents Bill of Rights

5 Pillars to "inform, guide, and direct all housing planning decisions and policies"

City of Santa Fe Resolution No. 2015-65 Passed Unanimously — July 29, 2015

LINK - Summary of Residents Bill of Rights, 2015

LINK - Text of Full Santa Fe City Resolution, 2015

LINK - Equitable Development & Risk of Displacement: Profiles of Four Santa Fe Neighborhoods, 2015

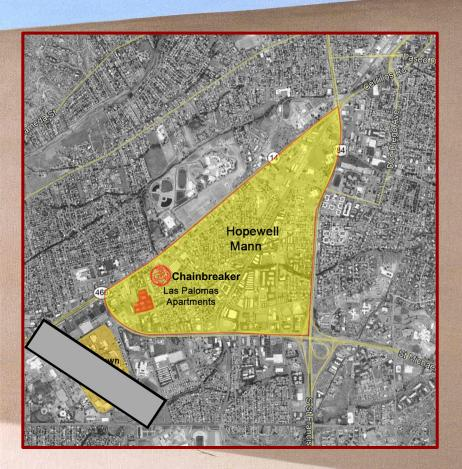
People's Platform

A Policy Guide for Development Without Displacement

10-Point Platform

<u>LINK</u> - Summary of People's Platform, 2017

THIS IS MIDTOWN







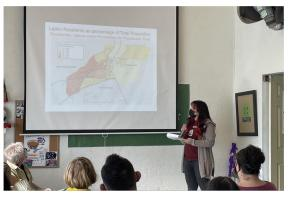
LINK - Evictions in the COVID-19 Era: A threat to family and community health in Santa Fe, 2020

<u>LINK</u> - Health, Healing, and Housing in Santa Fe: A research brief on community land trusts, Midtown, and a vision for post-pandemic development, 2020

<u>LINK</u> - Beyond Recovery: Policy Recommendations to Prevent Evictions and Promote Housing Security in Santa Fe, 2021

- **64 acres** of City-owned land in the Heart of Santa Fe.
- A potential of up to 100 acres total for development.
- May qualify for federal funds to address "Blight."






DATA GIVES THE FACTS PEOPLE TELL THE TRUTH







LINK - Article, The Nation, How the Pandemic Threw Fuel on a Growing Housing Movement, 2022



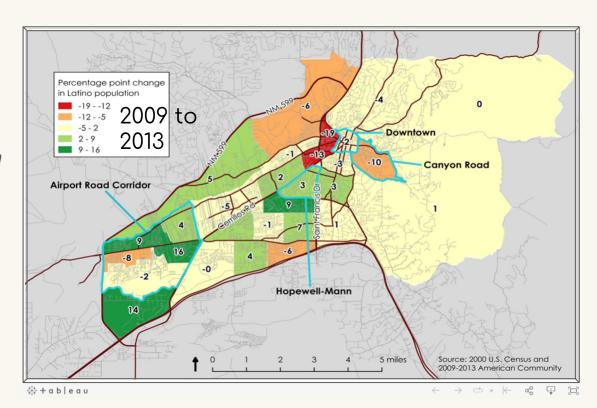
POPULATION

Totals

- By Tract, Sprawl, Growth
- Density, Needs, Zoning

By Race

- Percent of Population, Segregation
- Percent Change Over Time, Displacement





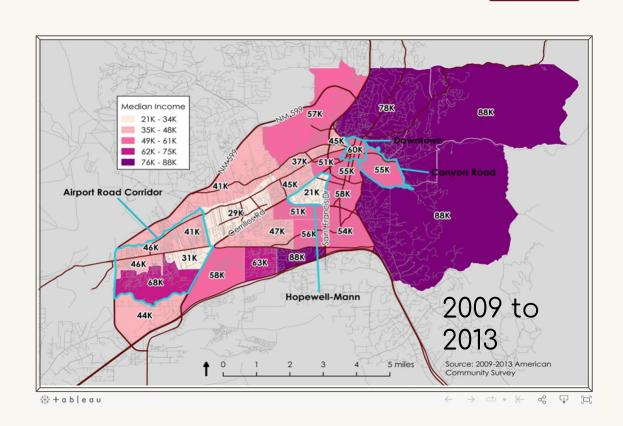
INCOME

Median Income

Change in AMI,
 Gentrification,
 Generational Cycles
 of Poverty

Rental Rates, Wages

Rent Burden





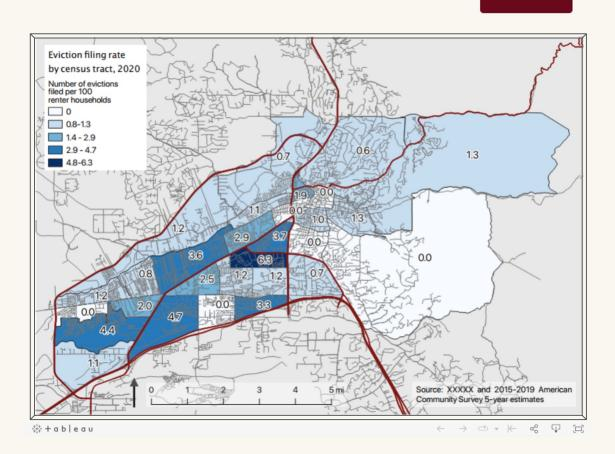
EVICTIONS

Pre-Pandemic

- Incomplete
- Low-Income Hotspots
- Target financial and legal assistance to hotspots

Beyond Recovery

- Debt calculations
- Housing needs



Cathy Garcia

Communications Organizer cathy @ chainbreaker.org







@ Chainbreaker SF

